



# VICMAP TOPOGRAPHIC MAPS ONLINE





State boundary...

**FRANSPORT** 

FEATURES

VEGETATION

Ш

Ĩ

= = = .)= =)	
Gate or cattlegrid, levee bank	<b>—</b>
Embankment, cutting	
Railway, tramway	
Railway station, railway siding	
Railway: disused, dismantled	Disused Dismantled
Railway bridge, railway tunnel	
Building, place of worship	PW
School, public hall, police station, fire station	s PH 😒 🖪
Ambulance, Neighbourhood Safer Place	A
SES, Hospital, Emergency Markers	S + ▲ <sup>BAY811</sup>
Pipeline, disappearing underground	Gas/Water
Power transmission line	Power Line
Trigonometric station, spot elevation	A <sup>83</sup> . <sup>34</sup>
Landmark area: quarry	Cump.
Landmark object: tank or well, tanks to scale.	Silo Oil
Mine, helipad	× (f)
Landmark area, recreation area	
Tree cover: scattered or medium, and dense	
Plantation type: hardwood, softwood, unknown	
Contours, rocky outcrop, hill shading	
Depression contours	V THE
Cliff, wind turbine	
Sand, sand dunes	
River, creek, crossing, adit	
Aqueduct, channel, drain	Drain
Lake: perennial, intermittent	
Dam or weir, dam carrying road	Falls
Falls, rapids	Rapids
Waterholes, swimming pool	•
Water well or bore, spring	Bore
Land subject to inundation	
Swamp or marsh	the colline colline colline colline colline colline colline
Shoreline with mud or sand flats, mangroves.	A CONTRACTOR
Rock: bare or awash, rocky ledge or reef	* *
Exposed wreck, lighthouse	→ ×
Breakwater, pier or jetty, boat ramp	

 - 0 1
 DAREBIN CITY



### VICMAP PRODUCTS

The Department of Environment, Land, Water and Planning's framework spatial information products are managed by Land Use Victoria (LUV) and distributed under the Vicmap brand. For more information visit www.land.vic.gov.au/maps-andspatial/spatial-data/vicmap-catalogue

Vicmap Topographic Specials - maps with noted attractions and tourist facilities covering popular areas in hardcopy format. Standard Topographic Series - maps covering the State at 1:25 000, 1:50 000, 1:100 000, also 1:30 000 A4 and 1:30 000 A3. Vicmap Digital

Vicinap Digital is the foundation spatial information in Victoria that is developed and managed by LUV. The information provides the foundation to Victoria's primary mapping and spatial information systems, and for building business information and systems. Vicmap Viewer

Vicmap Viewer is a mobile app that allows for the easy visities viewer is an operate upp data the second s Vicmap Viewer can be downloaded from Google Play and the Apple App Store.

#### Vicmap Hardcopy Maps

Vicmap hardcopy maps are available state-wide at a scale of 1:50,000, and selected 1:25 000 and 1;100 000 as well a Specials They can be accessed from vicmaptopo.land.vic.gov.au

#### FURTHER INFORMATION

email vicmap.info@delwp.vic.gov.au To find out more about DELWP visit www.delwp.vic.gov.au or contact the DELWP Customer Service Centre on 136 186 Copyright (c) The State of Victoria, Department of Environment,

Land, Water and Planning 2022. This publication may be of assistance to you but the State of Victoria, the State of South Australia and the State of New South Wales and its employees do not guarantee that the publication is without flaw of any kind or is wholly appropriate for your particular purpose and therefore disclaims all liability for any error, loss or other consequence which may arise from you relying on any information in this publication.

If you would like to receive this publication in an accessible format, such as large print or black and white, please telephone 136 186, or email customer.service@delwp.vic.gov.au. Deaf, hearing impaired or speech impaired? Call us via National Relay Service on 133 677 or visit www.relayservice.com.au

#### NOTES TO THE MAP USER

Roads - Depiction of roads and tracks on this map does not necessarily indicate a right of way. For the most up to date walking track information in Parks and Reserves refer to the Parks Victoria website: www.parks.vic.gov.au Tracks depicted in waterbodies are only accessible when waterbody is dry.

#### The Grampians Peak Trail

The Grampians Peaks Trail is a 164km, multi-day walk that showcases the many and varied landscapes across Grampians National Park (Gariwerd). The Trail is a challenging Grade 4 and 5 long distance hike, in some very remote and challenging areas of the park. It is important that hikers are experienced, prepared and have a good fitness level and navigation knowledge. For further information or to book your Grampians Peaks Trail experience, call into Brambuk the National Park and Cultural Centre in Halls Gap or visit parks.vic.gov.au

Waterbodies - Waterbodies displayed on this map depict the outline of the lake or reservoir at full supply level and may therefore not accurately reflect current water levels. Administrative Boundaries - The position of administrative boundaries shown on this map are only approximate. **Nomenclature** - Inclusion of a name on this map does not imply its approval by the relevant nomenclature authority. Maritime Navigation - This map is not to be used for

maritime navigation purposes. Interstate Data - SA and/or NSW data, if displayed on this map, may not exist over the full extent of this mapsheet, and/or may not match Vicmap data.

#### This map has been automatically generated and may contain errors.

#### GEOCENTRIC DATUM OF AUSTRALIA

This map is produced on the Geocentric Datum of Australia (GDA). GDA supersedes the Australian Geodetic Datum 1966 (AGD). For all practical purposes GDA is the same as the World Geodetic System (WGS84).



GDA





#### TECHNICAL NOTES PROJECTION:

Universal Transverse Mercator (UTM) Projection

DATUM: Horizontal: Geocentric Datum of Australia (GDA).

Vertical: Australian Height Datum (AHD).

GRID: Grid Interval 1000 metres. Map Grid of Australia 1994 (MGA94)

Tiles 7021 to 7627: Zone 54 Tiles 7721 to 8823: Zone 55

Grid values are shown in full at each grid corner of the map. FI EVATION.

## Contour interval 10 metres or 20 metres depending on terrain. Index contour interval is 100 metres.

ACCURACY: Standard of accuracy conforms to specificiations and classification AA1 of the survey Co-ordination (Surveys) Regulations 1992.

HORIZONTAL: +/- 12.5 metres of true position at map scale.

VERTICAL:

Not less than 90% of well defined detail within +/- half of the contour interval.

COMPILATION: Compiled from DELWP Vicmap and Victorian Spatial Data Library (VSDL) information.

The currency range of source data is as follows: Vicmap Transport: 2022

Vicmap Property: 2022 Vicmap Features of Interest: 2022

- Vicmap Vegetation (Treecover): 2022 Vicmap Vegetation (Plantation): 2021

Vicmap Hydro: 2022

Vicmap Elevation: 2022 Vicmap Admin (Local Government Areas): 2022

Victual Parks and Conservation Reserves information derived from Victual Property and other Victorian Government Data: 2022 Other Crown Land information derived from Vicmap Property and PLM100: 2022

SA and NSW topographic data sourced from Department for Environment and Heritage, and Department of Lands respectively: 2020

#### PRODUCTION:

Prepared under the direction of the Director, Land Use Victoria, Department of Environment, Land, Water and Planning, Victoria.

#### USER COMMENTS:

Users noting any errors or omissions are invited to notify (in writing) the Director, Land Use Victoria, Department of Environment,


Land, Water and Planning. Address: PO Box 500, East Melbourne, Victoria, 3002 Email: vicmap.help@delwp.vic.gov.au

#### Parks and Conservation Reserves Abbreviations

	BR	Bushland Reserve	MNP	Marine National Park
l	CGR	Cave and Geological Res.	MS	Marine Sanctuary
l	CR	Coastal Reserve	NCR	Nature Conservation Reserve
l	EA	Education Area	NFR	Natural Features Reserve
l	FFR	Flora and Fauna Res.	NFSR	Natural Features & Scenic Res
l	FR	Flora / Fauna Reserve	NHP	National Heritage Park
l	GLR	Gippsland Lakes Res.	NP	National Park
l	GR	Geological Reserve	RP	Regional Park
l	HA	Historic Area	SR	Scenic Reserve
l	HCFR	Historic and Cultural	SP	State Park
		Features Reserve	SSR	Stream Side Reserve
l	LR	Lake Reserve	WR	Wildlife Reserve

### SAMPLE MAP GRID REFERENCE MAY NOT BE RELEVANT TO MAP SHEET BEFORE GIVING A GRID REFERENCE,

ALWAYS STATE THE NAME, NUMBER AND DATUM OF THIS MAP



All maps are orientated towards Grid North

### Swamp or marsh HYDROGRAPHY Shoreline with m Rock: bare or aw Exposed wreck, li Breakwater, pier ADMINISTRATION Navigation beacon, wharf. Crown land, cadastre, restricted area.... Parks under National Parks Act ...... Local Government Area boundary......

X





